



Maps Source: http://www.nationalgeographic.com/xpeditions/atlas/

Directions: Print cards on 110 pound paper. Print card backs on each page (optional). Cut out cards on gray lines. Round card corners with corner cutter (optional). Maps Modified by: Clark Ness



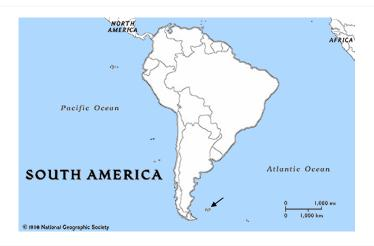
































































































South America

Countries included in this game:

Argentina

Bolivia

Brazil

Chile

Colombia

Ecuador

Falkland Islands (Overseas territory of United Kingdom)

French Guiana (Overseas department of France)

Guyana

Paraguay

Peru

Suriname

Uruguay

Venezuela

