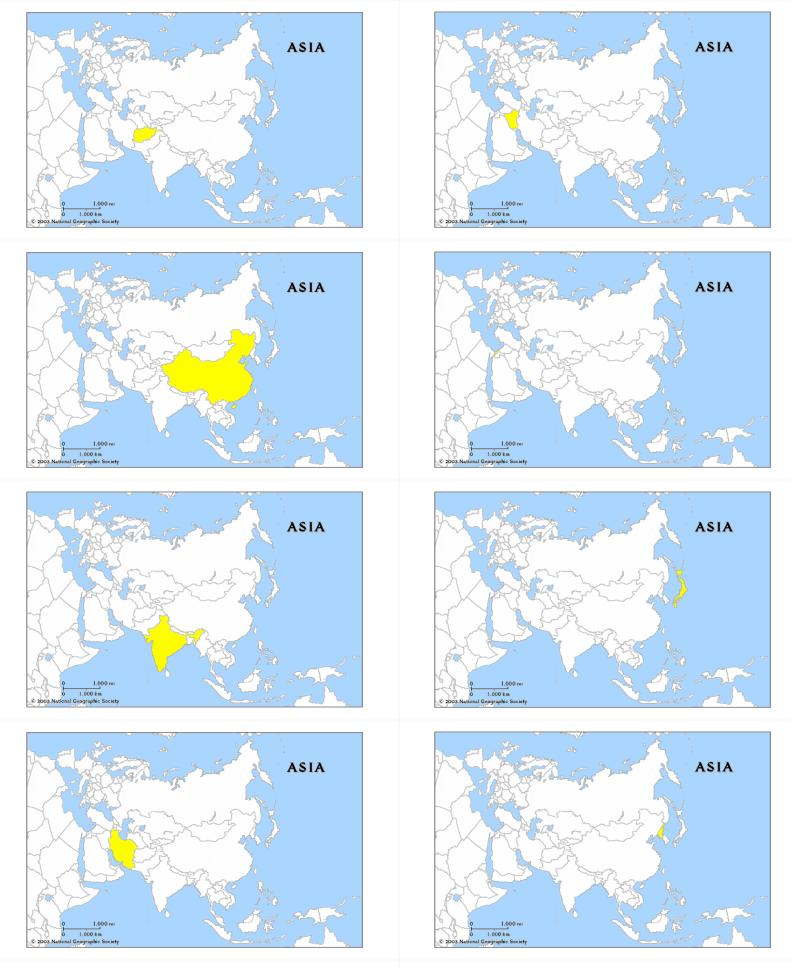




Directions: Print cards on 110 pound paper. Print card backs on each page (optional). Maps Source: http://www.nationalgeographic.com/xpeditions/atlas/



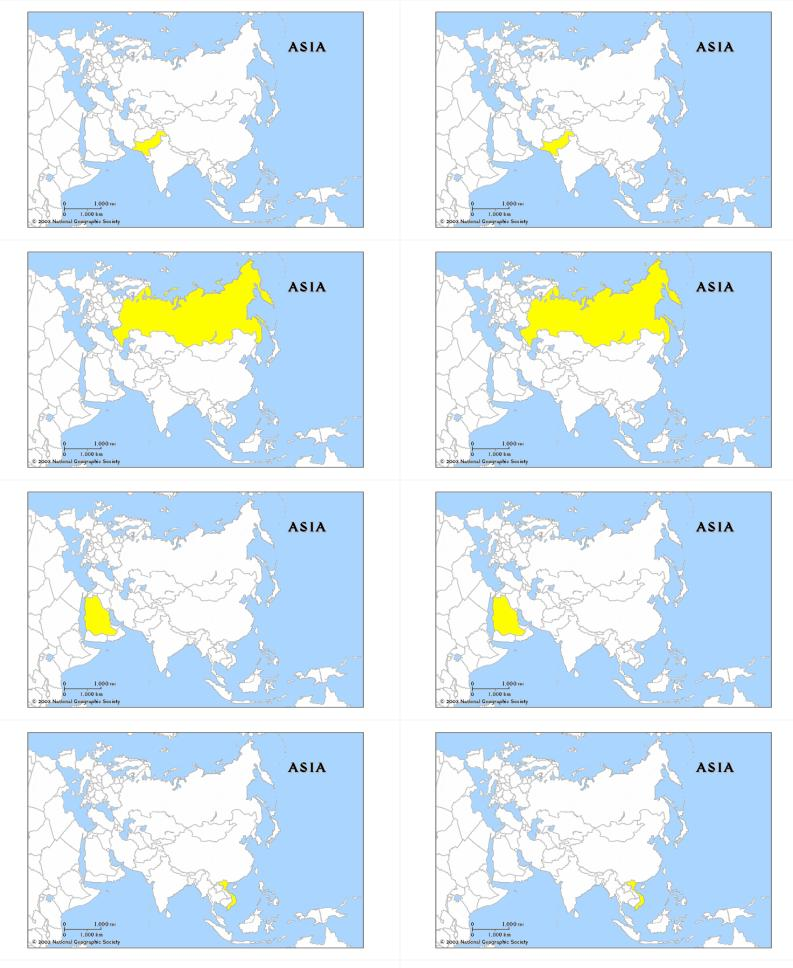
Directions: Print cards on 110 pound paper. Print card backs on each page (optional). Maps Source: http://www.nationalgeographic.com/xpeditions/atlas/




Directions: Print cards on 110 pound paper. Print card backs on each page (optional). Maps Source: http://www.nationalgeographic.com/xpeditions/atlas/




Directions: Print cards on 110 pound paper. Print card backs on each page (optional). Maps Source: http://www.nationalgeographic.com/xpeditions/atlas/



Directions: Print cards on 110 pound paper. Print card backs on each page (optional). Maps Source: http://www.nationalgeographic.com/xpeditions/atlas/



Directions: Print cards on 110 pound paper. Print card backs on each page (optional). Maps Source: http://www.nationalgeographic.com/xpeditions/atlas/



Asia 1

Asia 1



The proving of the proving the properties of the proving the provi

Asia 1 Cards Countries

Afghanistan China India Iran Iraq Israel Japan North Korea Pakistan Russia Saudi Arabia Vietnam